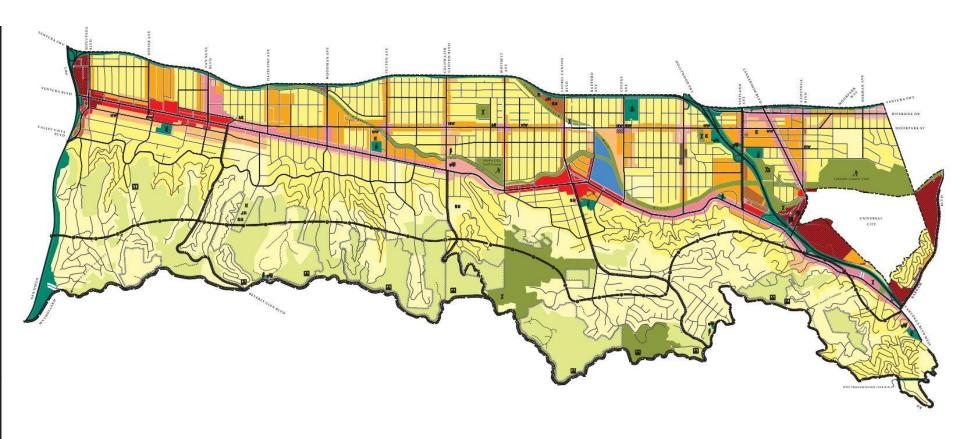


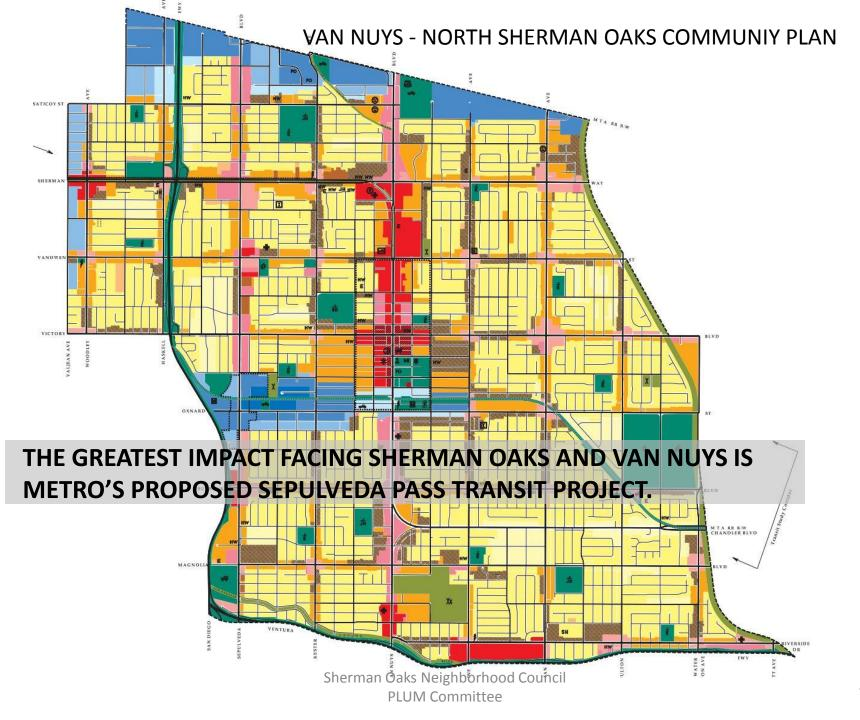
Sherman Oaks Neighborhood Council
PLUM Committee





SHERMAN OAKS - STUDIO CITY - TOLUCA LAKE - CAHUENGA PASS COMMUNITY PLAN

WE ARE PLANNING FOR THE NEXT 20 YEARS



Metro's Proposed Sepulveda Pass Transit Concepts











Fully Underground Valley Elevated
Sherman Oaks Neighborhood Council
PLUM Committee

5








EXISTING SUBWAY

METRO'S
PROPOSAL
WILL NOT
ALLOW LEFT
TURNS AT ANY
INTERSECTION
ON SEPULVEDA
BLVD.



METRO PROPOSAL

ELEVATED TRAIN

Sepulveda at Ventura



EXISTING SUBWAY

THE CURRENT
METRO
ALTERNATIVE
WILL TAKE
OUT 100+
CONDOS AND
APARTMENTS




METRO PROPOSAL
Sepulveda at Sutton

ELEVATED TRAIN



We will not accept any above ground mass transit in Sherman Oaks!



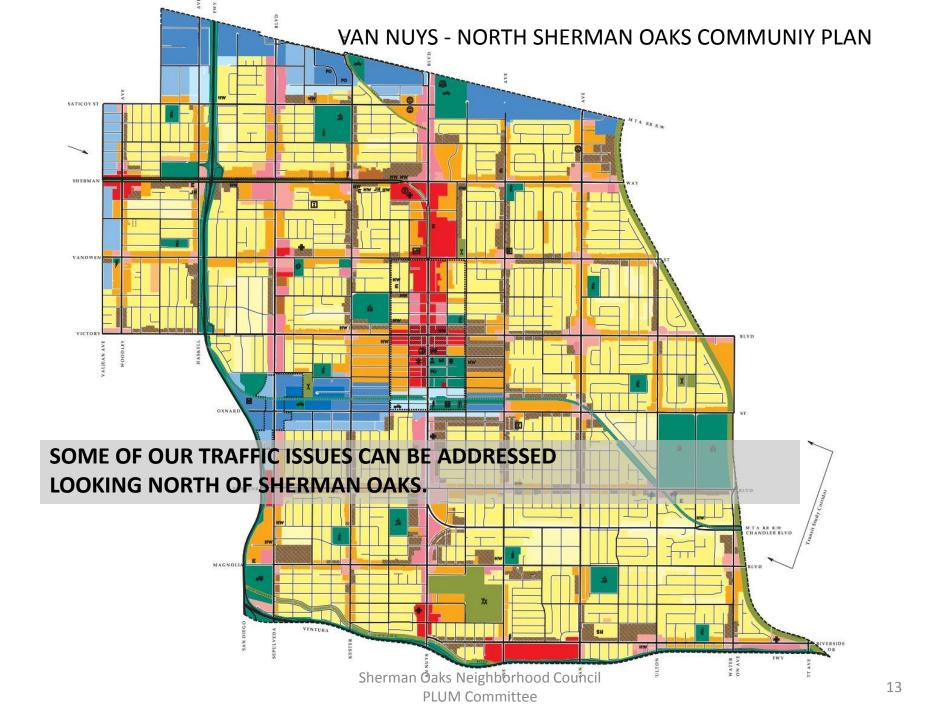


MRT 2 Motion to Approve Concept

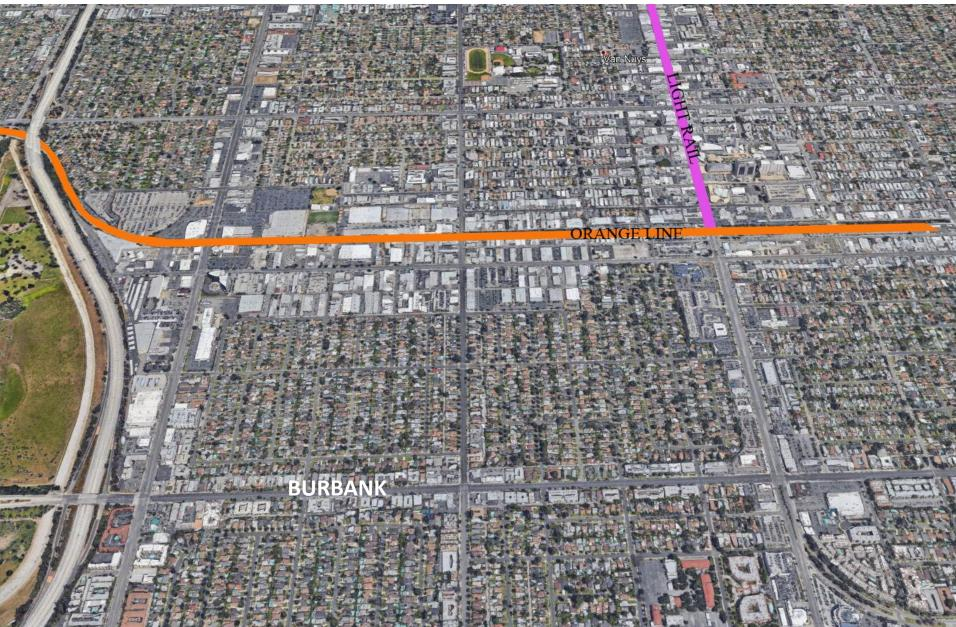
Motion, March 7, 2019: The Sherman Oaks Neighborhood Council prefers HRT 1 and HRT 2 but recommends *the only* above grade acceptable option to study is MRT 2; to have the monorail run from the northern terminus at Van Nuys Metrolink down the center of the 405 freeway to LAX.



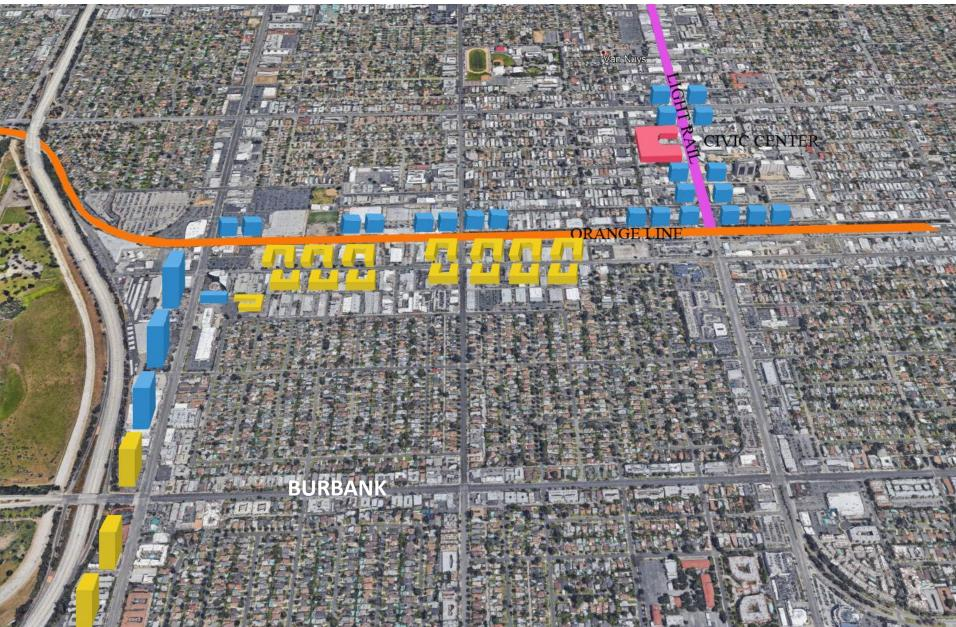
Approved by the Sherman Oaks Neighborhood Council Board & Sherman Oaks Homeowners Association Board



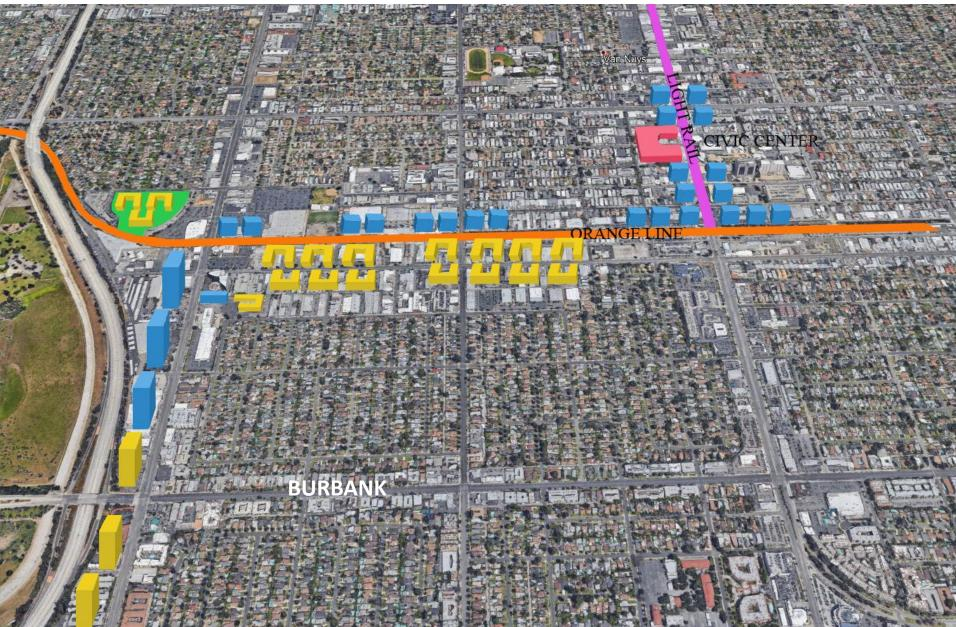
MOBILITY - MASS TRANSIT



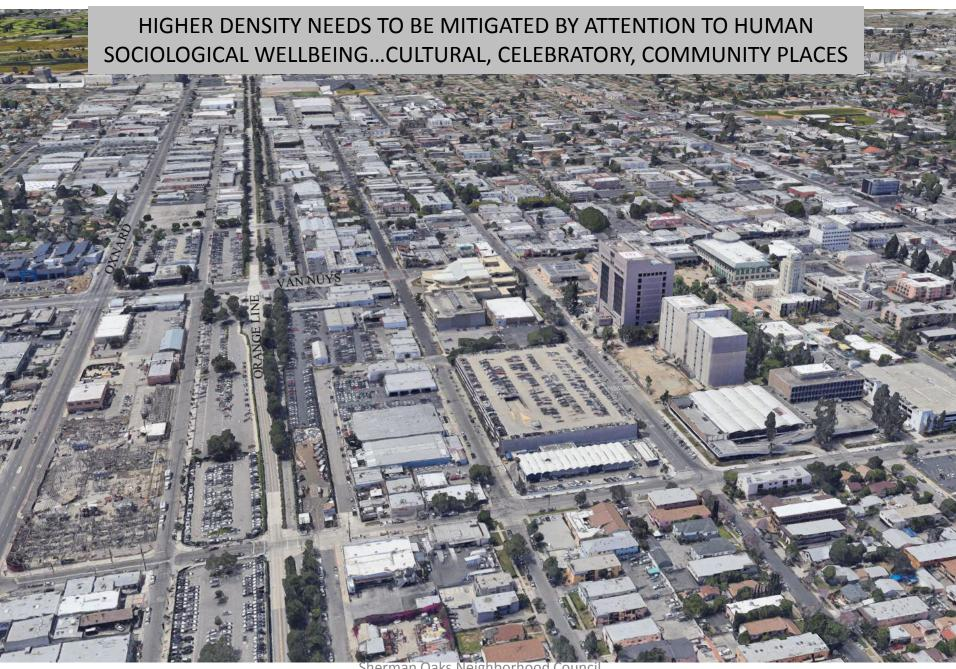
MOBILITY - MASS TRANSIT

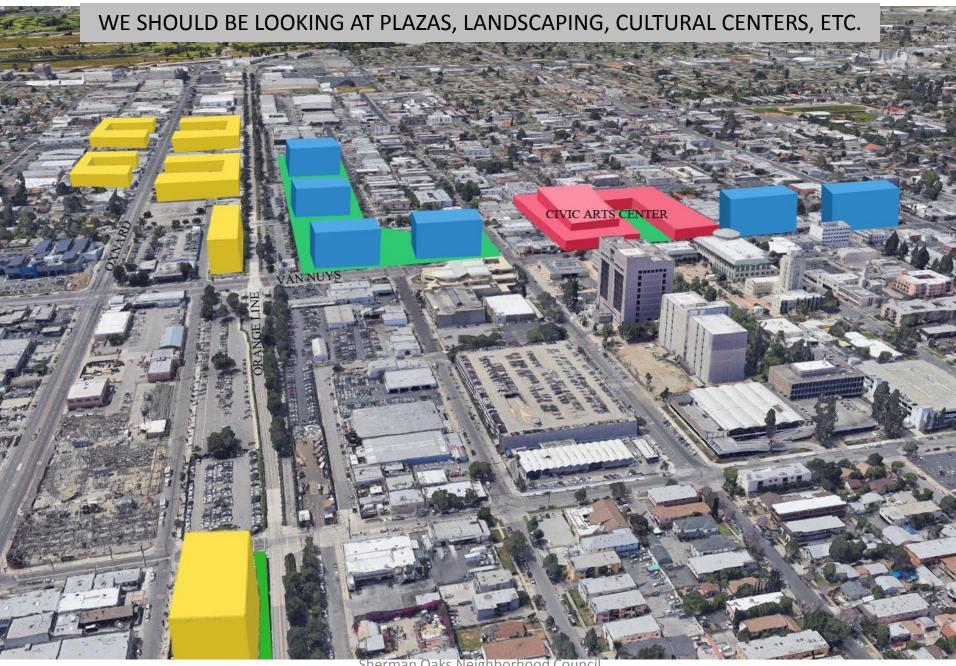


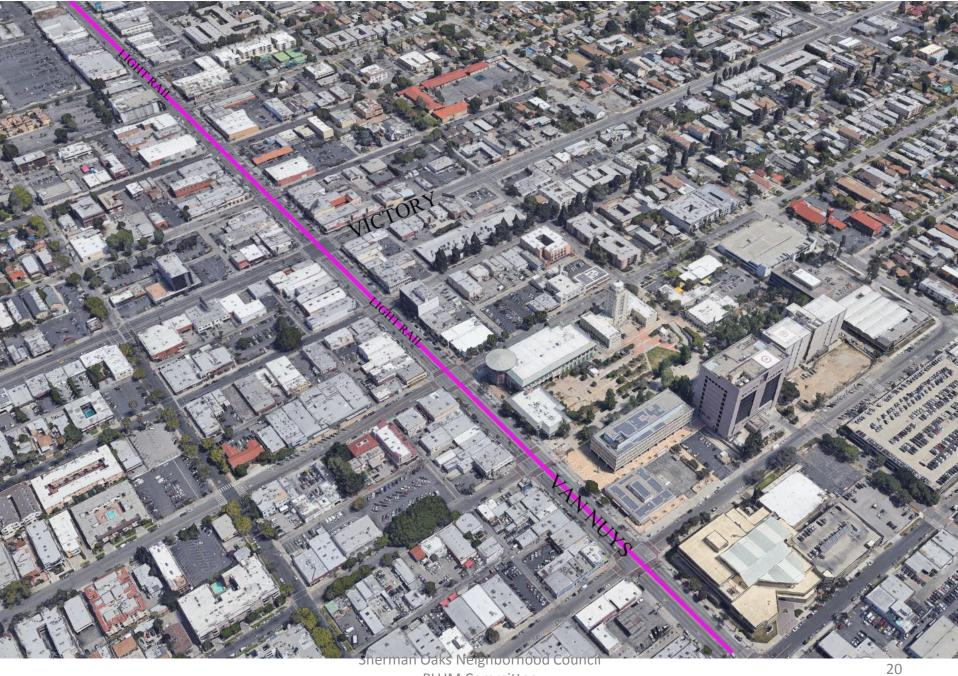
MOBILITY - MASS TRANSIT

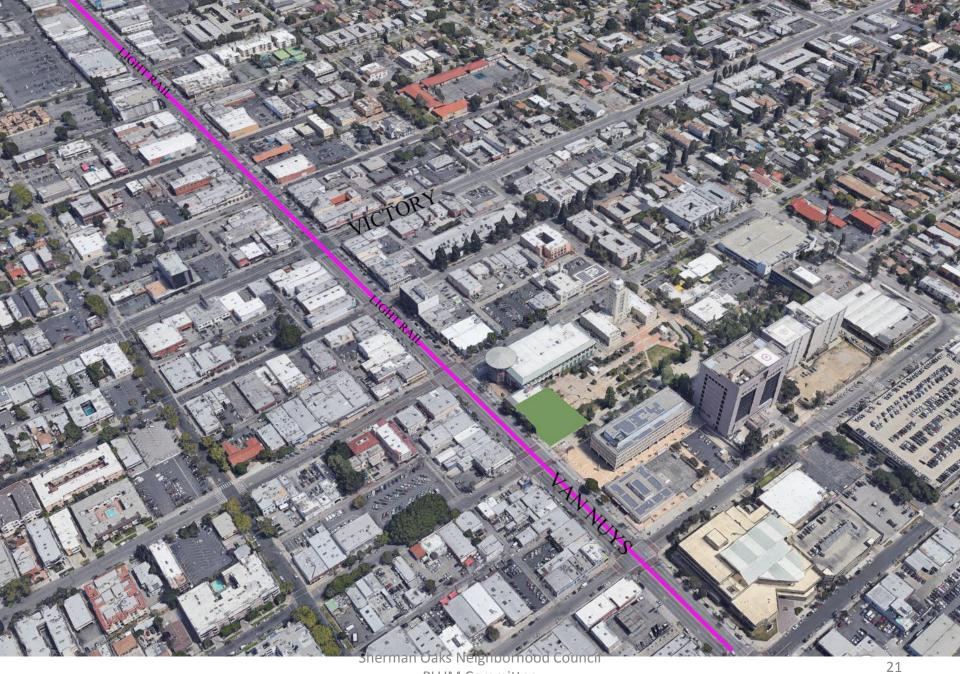






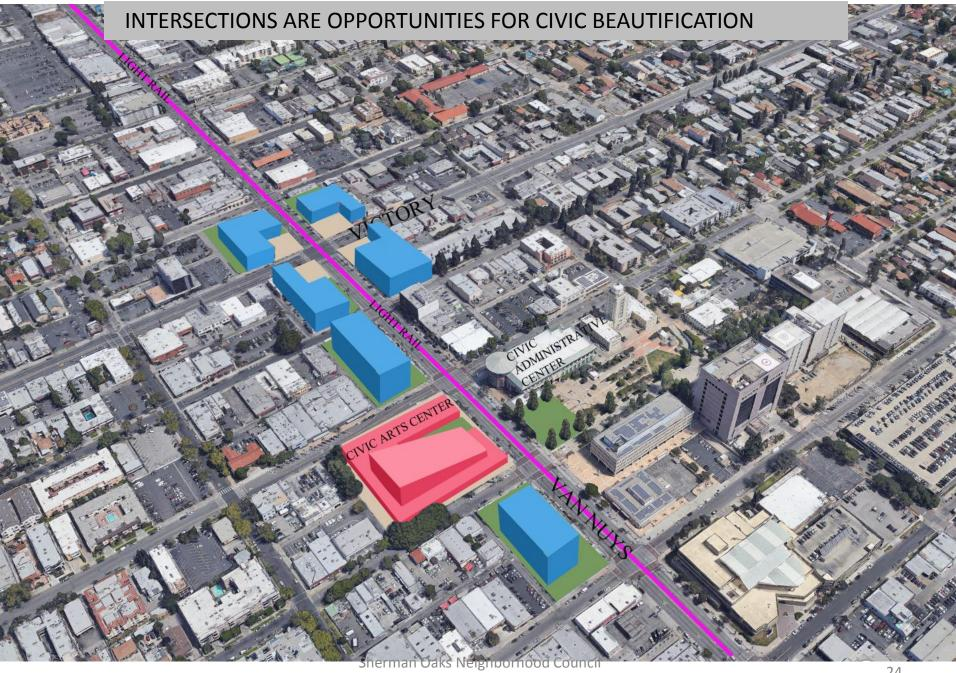














OTHER OPPORTUNITIES TO ENHANCE LIVABILITY AROUND TRANSIT







FREEWAY ON-RAMPS Sherman Oaks Neighborhood Council



FREEWAY ON-RAMPS Sherman Oaks Neighborhood Council



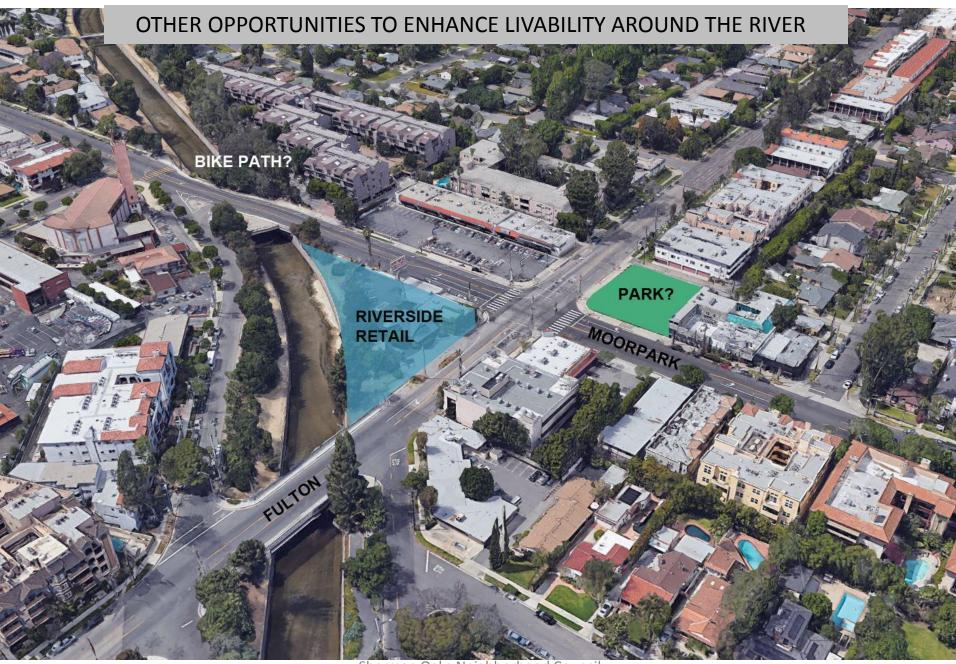
FREEWAY ON-RAMPS Sherman Oaks Neighborhood Council

2013-2018 **PREFABRICATED** NORTH BRIDGE PARK ERSIDE PROPOSED PLAZA UNDER 101 FWY $101 \, \overline{\text{FWY}}$ LINEAR PARK LINEAR PARK HORTENSE BIKE PATH WALKING PATH **BRIDGE** PLAZA UNDER FWY SHERMAN OAKS COMMUNITY STUDY **BIKEWAY & PEDESTRIAN OPPORTUNITIES**

LA RIVER

Sherman Oaks Neighborhood Council **PLUM Committee**

COPYRIGHT KALBAN ARCHITECTS 2018



SHERMAN OAKS TRAFFIC SUFFERS FROM DECISIONS MADE DECADES AGO CONNECTIVITY WAS LOST WHEN STREETS WERE VACATED BY DEVELOPMENT THIS SHOULD BE REMEDIED BY NEW DEVELOPMENT OPPORTUNITIES



SHERMAN OAKS TRAFFIC SUFFERS FROM DECISIONS MADE DECADES AGO CONNECTIVITY WAS LOST WHEN STREETS WERE VACATED BY DEVELOPMENT THIS SHOULD BE REMEDIED BY NEW DEVELOPMENT OPPORTUNITIES




THIS IS ALSO A LIFE SAFETY ISSUE, EMERGENCY VEHICLES HAVE NO ALTERNATE ROUTE








MOBILITY - ALTERNATIVE ROUTES



Sherman Oaks Neighborhood Council PLUM Committee



Sherman Oaks Neighborhood Council PLUM Committee



Sherman Oaks Neighborhood Council PLUM Committee



Sherman Oaks Neighborhood Council PLUM Committee




Sherman Oaks Neighborhood Council PLUM Committee

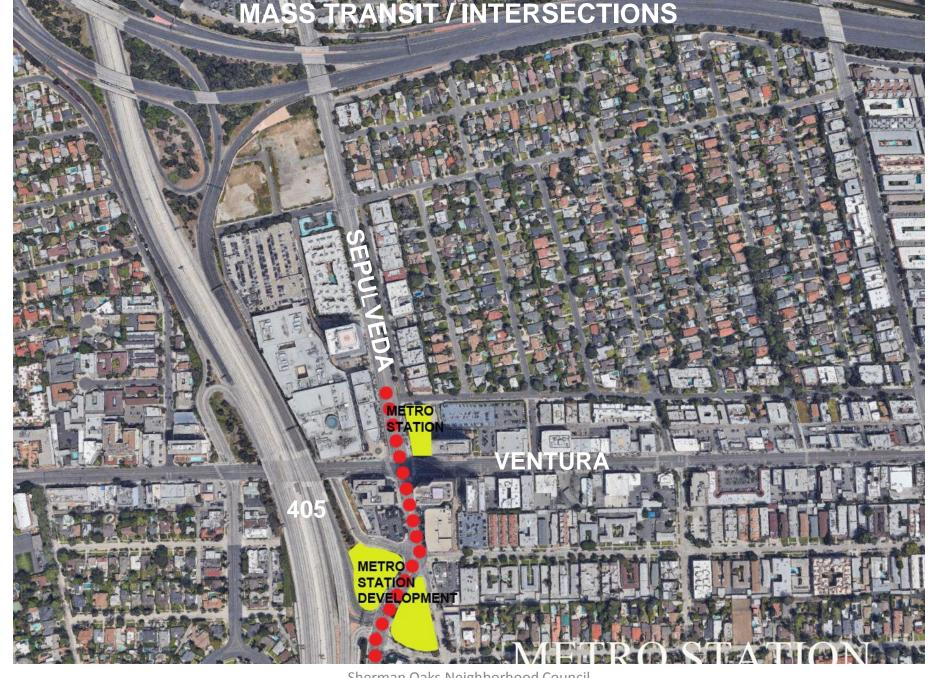


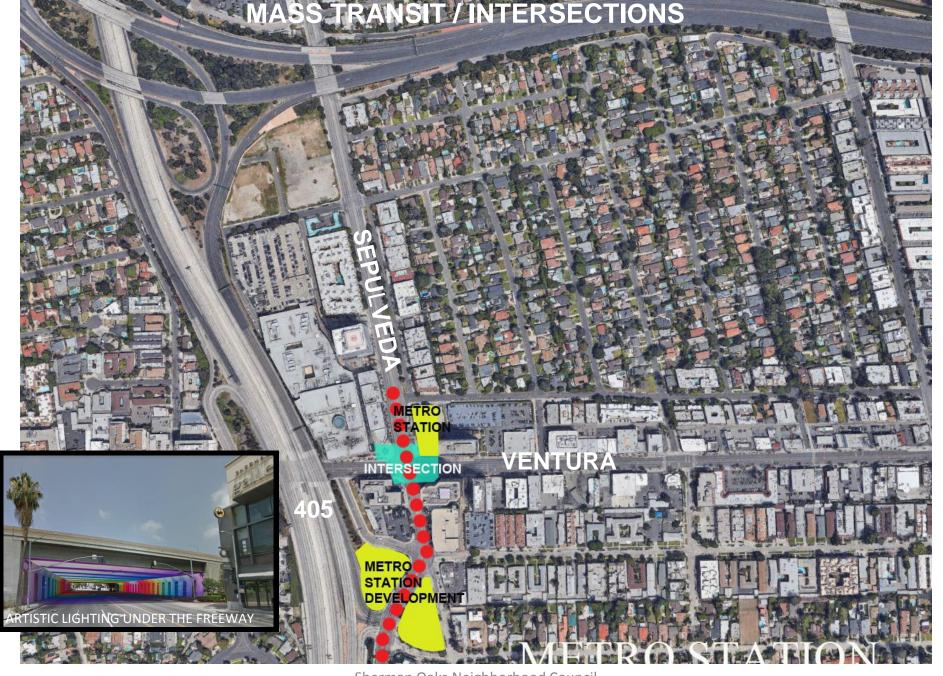
Sherman Oaks Neighborhood Council PLUM Committee

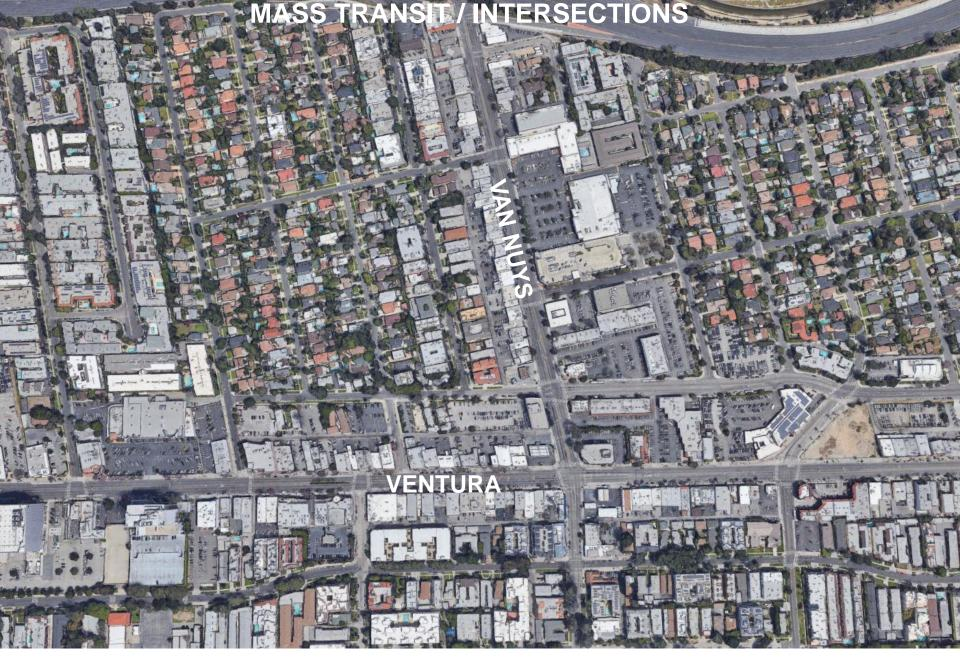


Sherman Oaks Neighborhood Council PLUM Committee

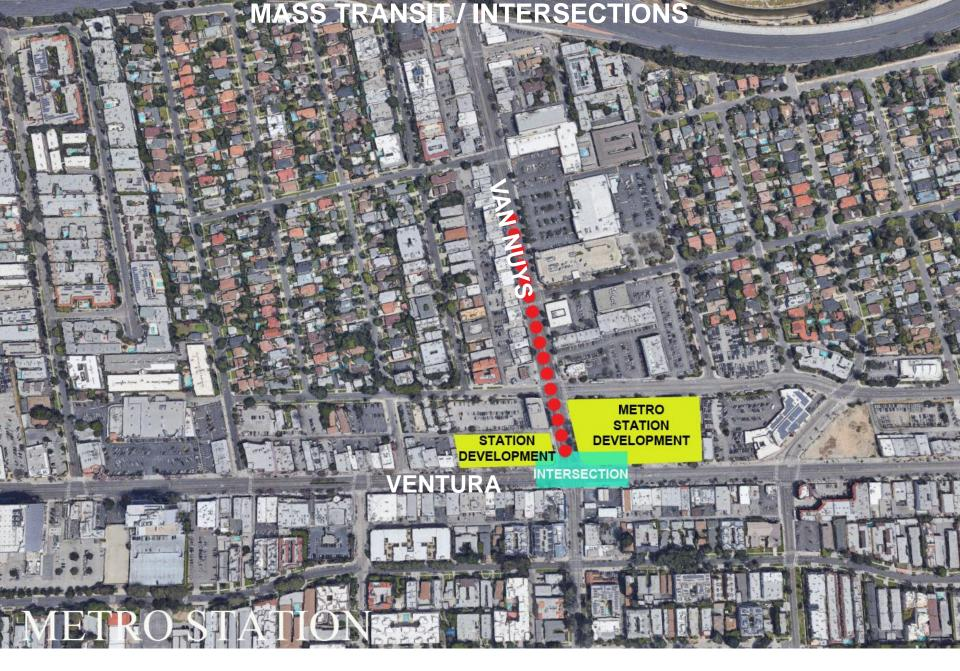


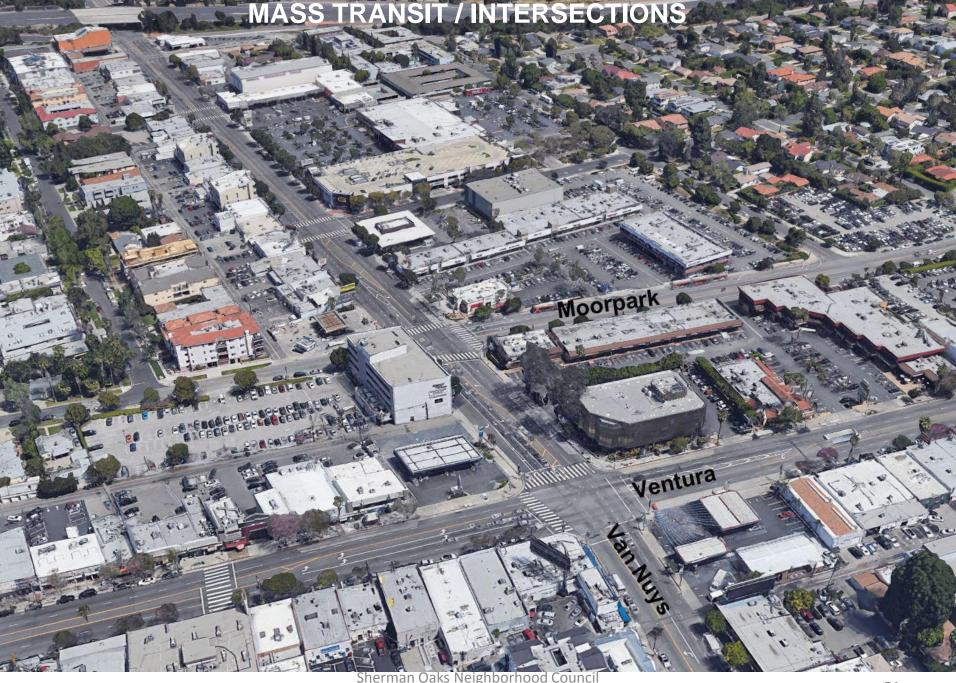




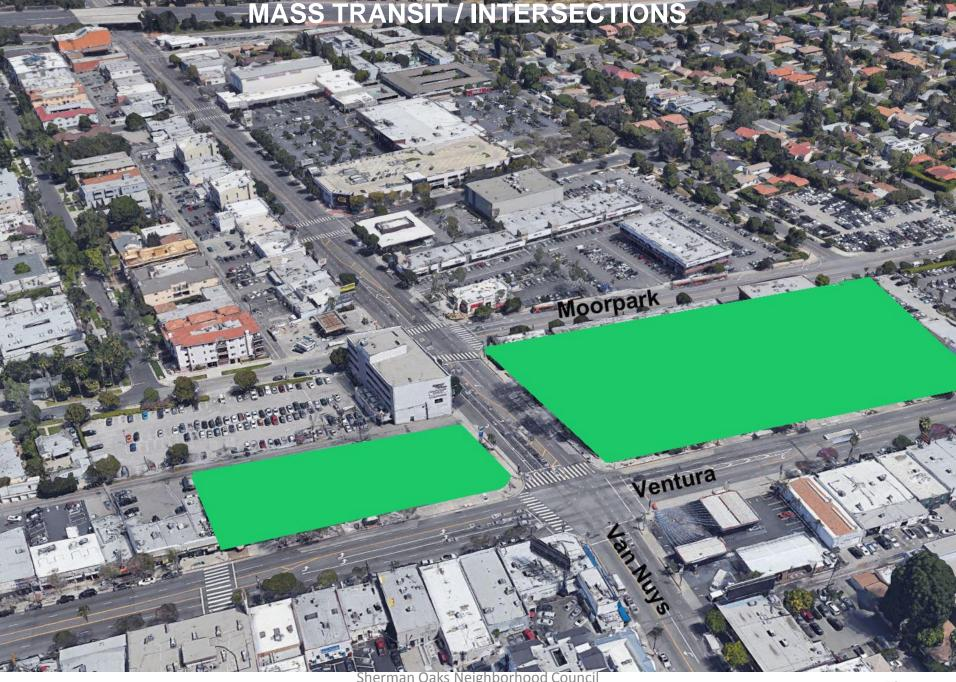






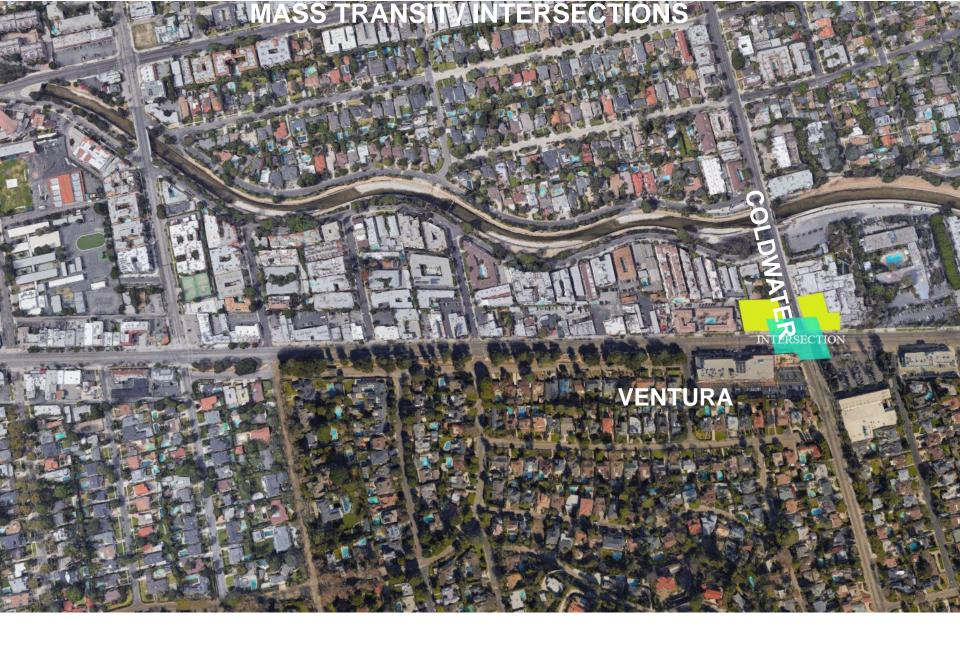


Sherman Oaks Neighborhood Council
PLUM Committee



Sherman Oaks Neighborhood Council
PLUM Committee





TRANSIT OPTIONS

Corridors

Trending: Retrofitting with multi-modal transportation + infrastructure





TRANSIT OPTIONS

E-Velopods



Lime/E.L.F.



Moped-share



Ionex

Reconfigurable Vehicles





Toyota

Amenity Fleets



Envoy

TRANSIT OPTIONS




















Community Parking Structures





Community Parking Structures



Opportunities for potential community parking sites.

MOBILITY - PEDESTRIANS






Sherman Oaks Neighborhood Council PLUM Committee

LA RIVER VALLEY BIKEWAYS AND GREEWNAYS DESIGN COMPLETION PROJECT

STREET CROSSINGS | TUNNELS



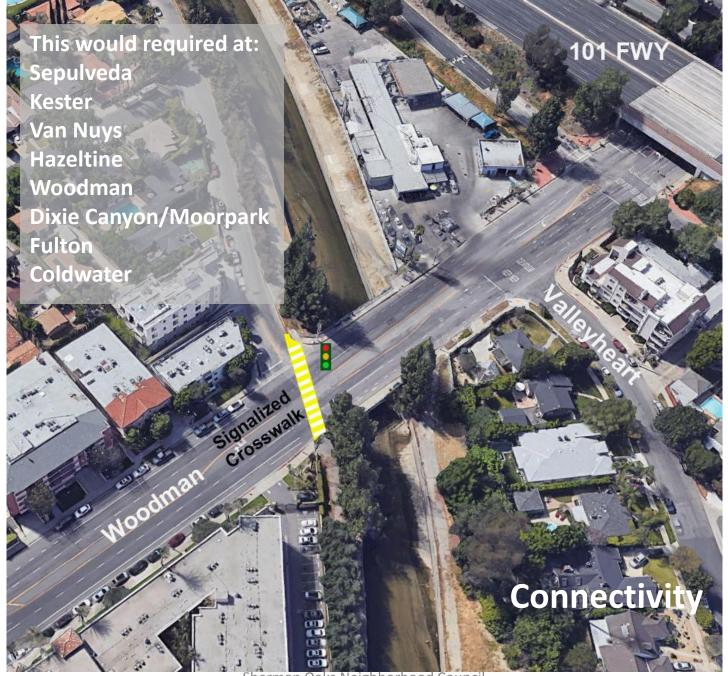




Sherman Oaks Neighborhood Council
PLUM Committee




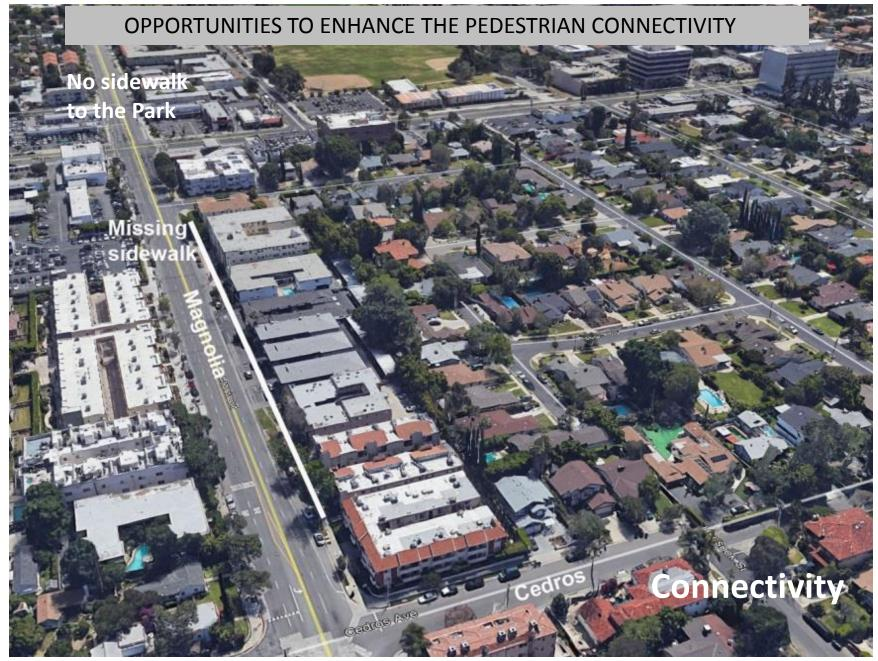
Sherman Oaks Neighborhood Council
PLUM Committee


























No Sidewalks along many major streets

There are many other "missing" sidewalks or interruptions. Examples: the west side of Coldwater between Riverside and Magnolia (also between Moorpark and Ventura Boulevard); south side of Riverside between Coldwater and Fulton.

These are major streets that have poor pedestrian connections and discourage safe, walkable neighborhoods.

Connectivity

OPPORTUNITIES TO ENHANCE THE PEDESTRIAN CONNECTIVITY





Intersections that flood

Riverside at Coldwater; Riverside at Van Noord Do not have storm drain inlets.

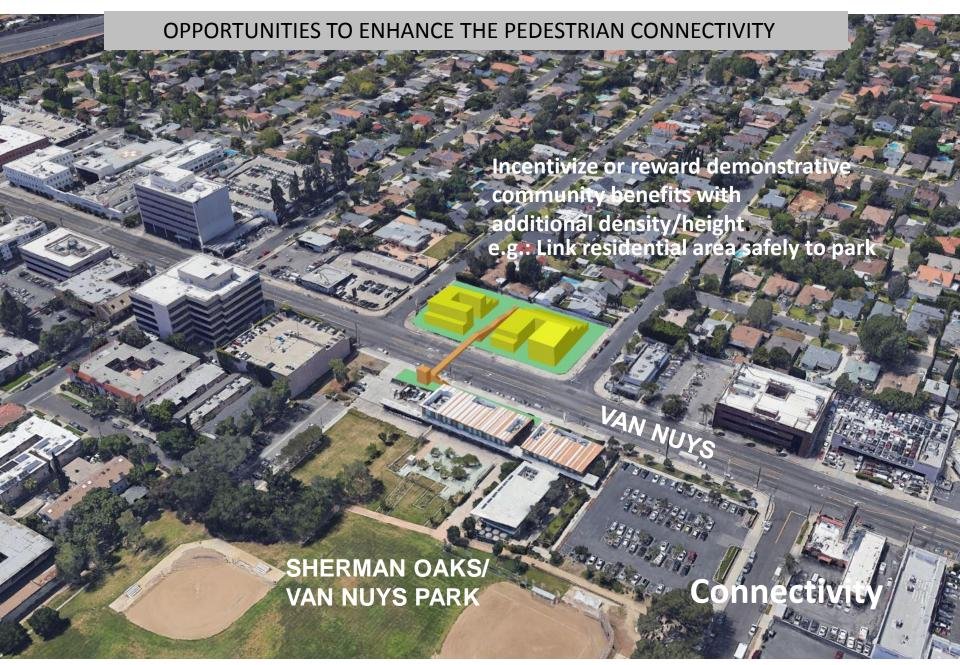
Ventura at Cedros and the south side of Ventura flood.

These conditions occur throughout Sherman Oaks making uncomfortable and dangerous pedestrian situations.

Connectivity













RESIDENTIAL TRAFFIC CALMING





Sherman Oaks Neighborhood Council **PLUM Committee**



NEW YORK DRIVERLESS-CAR PROPOSALS





Sherman Oaks Neighborhood Council PLUM Committee







Sherman Oaks Neighborhood Council PLUM Committee




Sherman Oaks Neighborhood Council
PLUM Committee





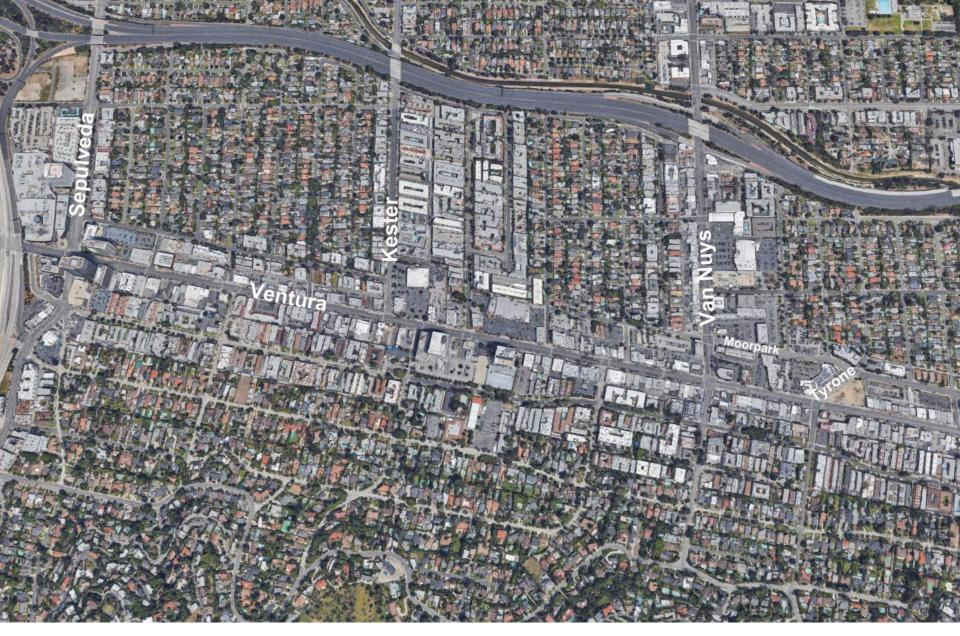




Sherman Oaks Neighborhood Council
PLUM Committee

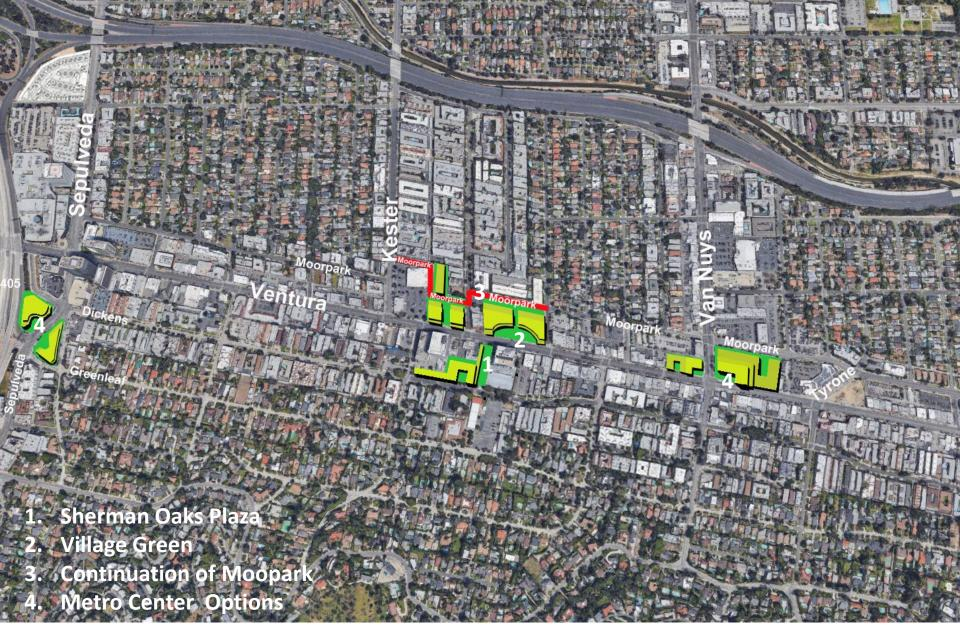







Sherman Oaks Opportunity Sites

Sherman Oaks Neighborhood Council PLUM Committee



Sherman Oaks Opportunity Sites



MOTION:

Recommend Approval of the Mobility Study of the Community Plan Update